### **The Sustainable Development Strategy**

### 2. Promoting Sustainable Development

Green Belt boundary amendments to the existing Green Belt and Rural Area boundary:

| Hemel Hempstead |   |  |  |
|-----------------|---|--|--|
| GB/1            | LA1 Marchmont Farm,<br>Hemel Hempstead  | Local Allocation – removal from the Green<br>Belt and addition to the settlement of Hemel<br>Hempstead   |  |
| GB/2            | LA2 Old Town, Hemel<br>Hempstead  | Local Allocation – removal from the Green<br>Belt and addition to the settlement of Hemel<br>Hempstead   |  |
| GB/3            | LA3 West Hemel<br>Hempstead   | Local Allocation – removal from the Green<br>Belt and addition to the settlement of Hemel<br>Hempstead   |  |
| GB/4            | Land at A41 between Old<br>Fishery Lane and London<br>Road, Hemel Hempstead   | Removal from the Green Belt and addition to the settlement of Hemel Hempstead  |  |
| GB/5            | Land at A41 land adjoining<br>Roughdown Common and<br>Hemel Hempstead station | Regularising of Green Belt boundary including: a small addition to the Green Belt; and larger area removed from the Green Belt and addition to the settlement of Hemel Hempstead |  |
| GB/6            | Land at the junction of Lower Road and Bunkers Lane. Hemel Hempstead          | Removal from the settlement of Hemel Hempstead and addition to the Green Belt  |  |
| Berkhar         |   |  |  |
| GB/7            | LA4 Hanburys,<br>Berkhamsted  | Local Allocation – removal from the Green Belt and addition to the settlement of Berkhamsted   |  |
| GB/8            | Land above the Chiltern Park Estate, Berkhamsted                              | Removal from the settlement of Berkhamsted and addition to the Green Belt  |  |
| Tring           |   |  |  |
| GB/9            | LA5 West Tring  | Local Allocation – removal from the Green Belt and addition to the settlement of Tring   |  |
| GB/10           | Land at and adjoining<br>Garden House, London<br>Road, Tring                  | Removal from the Green Belt and addition to the settlement of Tring  |  |
| GB/11           | Land at Ridge View off<br>Marshcroft Lane, Tring                              | Removal from the settlement of Tring and addition to the Green Belt  |  |
| Bovingo         |   |  |  |
| GB/12           | LA6 Bovingdon   | Local Allocation – removal from the Green Belt and addition to the settlement of Bovingdon   |  |
| GB/13           | Land at Bovingdon Court, Bovingdon  | Removal from the settlement of Bovingdon and addition to the Green Belt  |  |
| GB/14           | Land at Chipperfield Road,<br>Bovingdon                                       | Removal from the Green Belt and addition to the settlement of Bovingdon  |  |
| GB/15           | Land at Church Street,<br>Bovingdon   | Removal from the settlement of Bovingdon and addition to the Green Belt  |  |

| Markyate |  |  |
|----------|--|--|
| GB/16    | 127a London Road,                                | Removal from the Green Belt and addition   |
|          | Markyate   | to the settlement of Markyate  |
| GB/17    | Land rear of Farrier Top and                     | Removal from the Green Belt and addition   |
|          | High View, Markyate                              | to the settlement of Markyate.   |
| Other    |  |  |
| GB/18    | Land west of Cupid Green Lane north of Hemel     | Removal from the Rural Area and addition to the Green Belt   |
|          | Hempstead  |  |
| GB/19    | Land at Frithsden Beeches,<br>Berkhamsted Common | Regularising of the Green Belt to align<br>boundary to field boundary including small<br>scale addition and removal from the Green<br>Belt to the Rural Area |
| GB/20    | Land adjoining New Road,                         | Removal from the Green Belt and addition   |
|          | Berkhamsted Common                               | to the Rural Area  |

### **Key to Proposed Green Belt Boundary Amendments:**

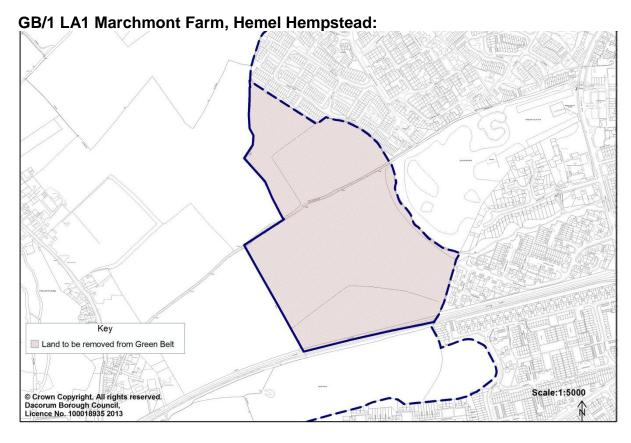
# INNER GREEN BELT BOUNDARY WITH A SETTLEMENT OUTER GREEN BELT BOUNDARY WITH THE RURAL AREA

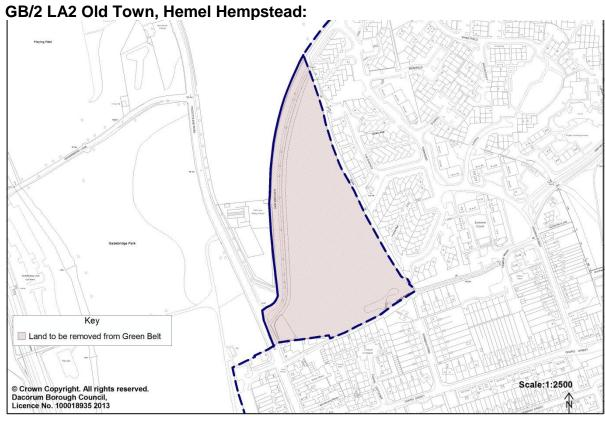
**OUTER GREEN BELT BOUNDARY WITH MARKYATE** 

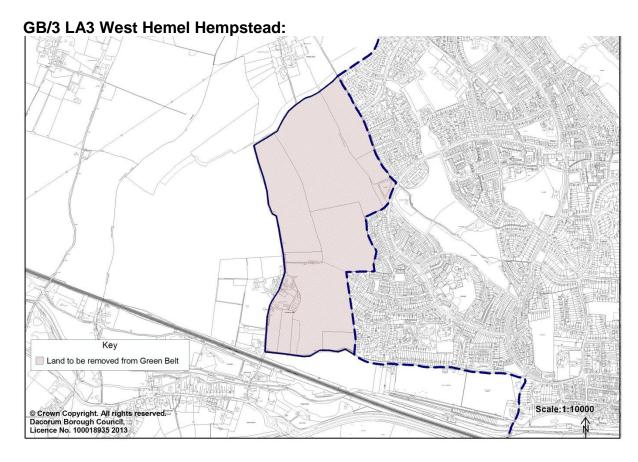
#### **PROPOSED BOUNDARY:**

**EXISTING BOUNDARY:** 

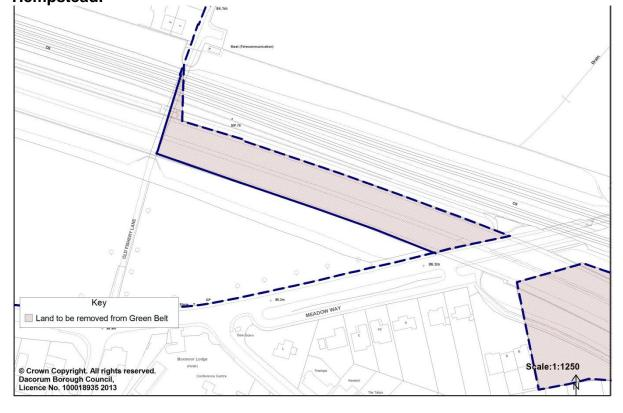
| INNER GREEN BELT BOUNDARY                     |
|---|
| OUTER GREEN BELT BOUNDARY WITH THE RURAL AREA |
| OUTER GREEN BELT BOUNDARY WITH MARKYATE       |
| LAND TO BE REMOVED FROM THE GREEN BELT        |
| LAND TO BE ADDED TO THE GREEN BELT            |





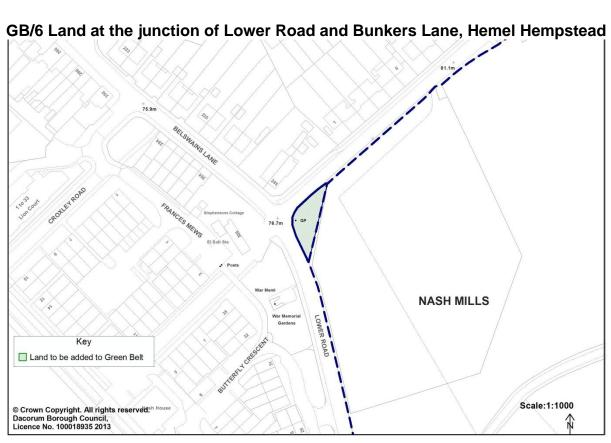


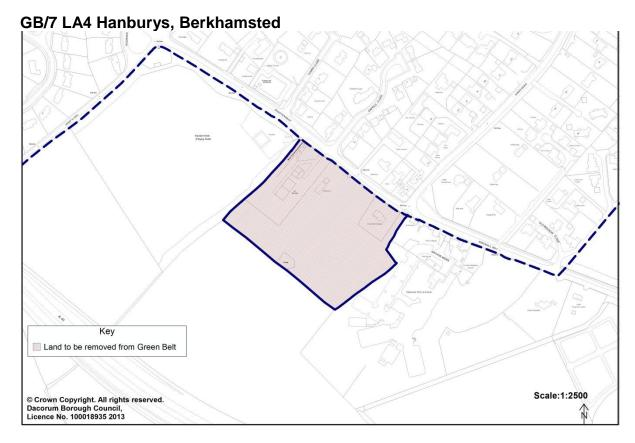
**GB/4** Land at A41 between Old Fishery Lane and London Road, Hemel Hempstead:

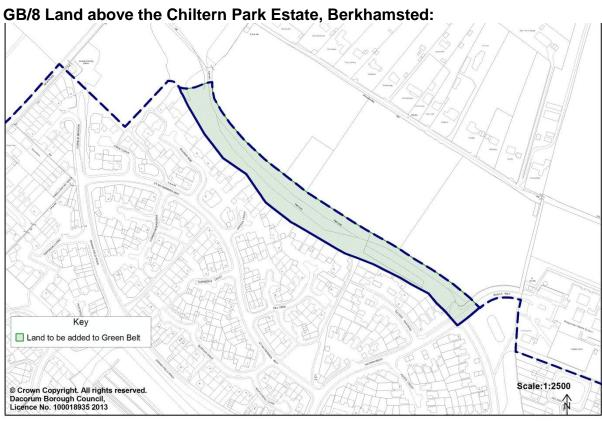


# **GB/5 Land at A41 land adjoining Roughdown Common and Hemel Hempstead station:**



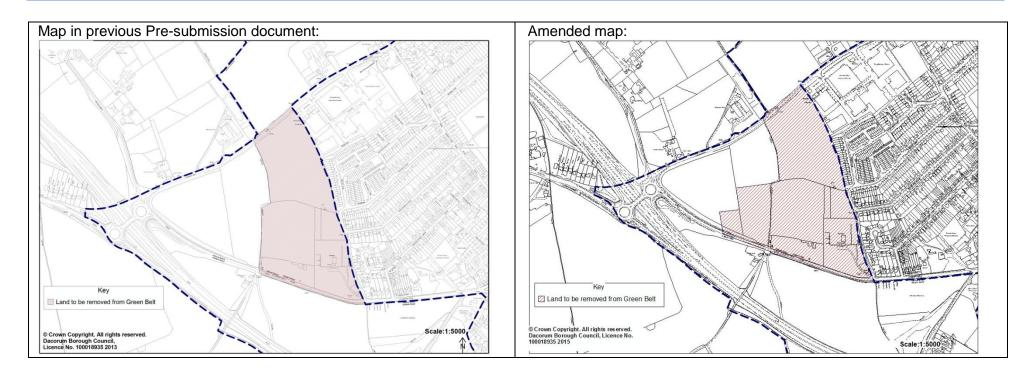




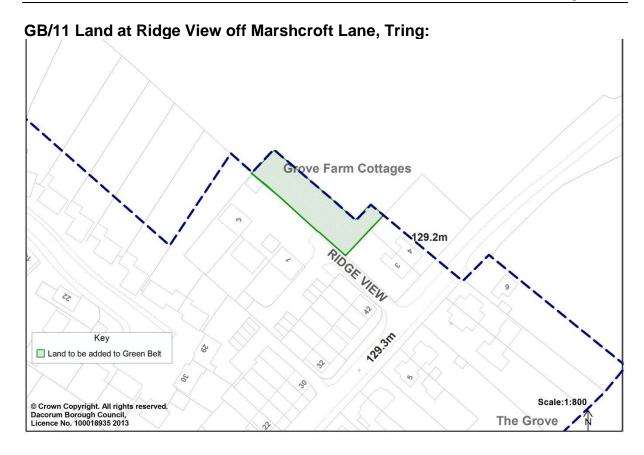


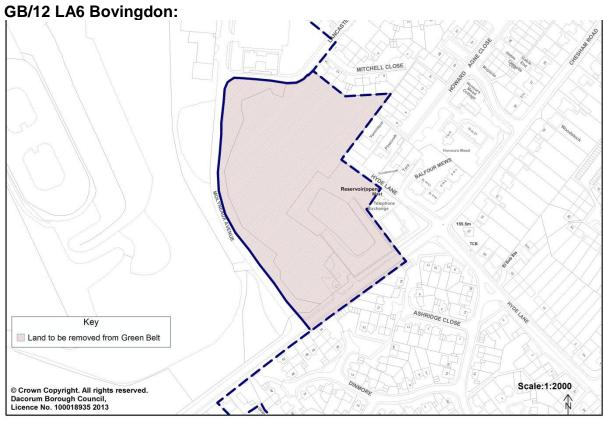
### **GB/9 LA5 West Tring:**

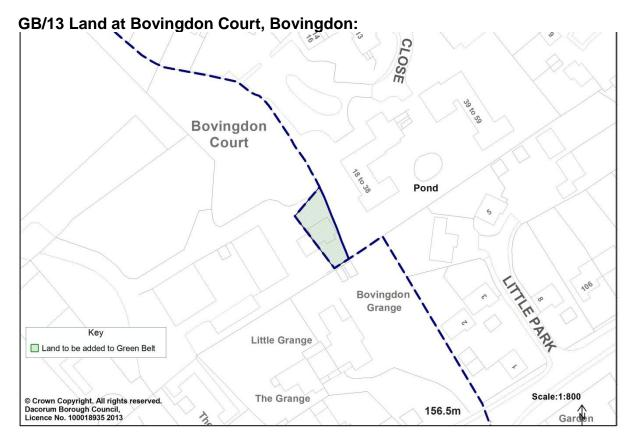
### SC1 (below)

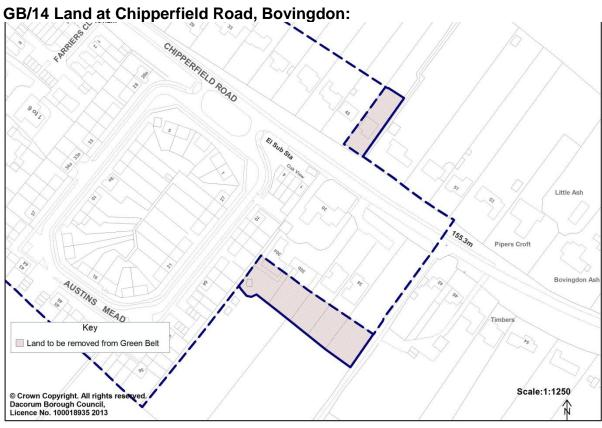


### **GB/10** Land at and adjoining Garden House, London Road, Tring: B 4635 138.6m Dunsley LONDON ROAD DUNSLEY PLACE Pond Orchard Dunsley House House The Garden House Beechwood Superstore Key Land to be removed from Green Belt Scale:1:1000 © Crown Copyright. All rights reserved. Dacorum Borough Council, Licence No. 100018935 2013

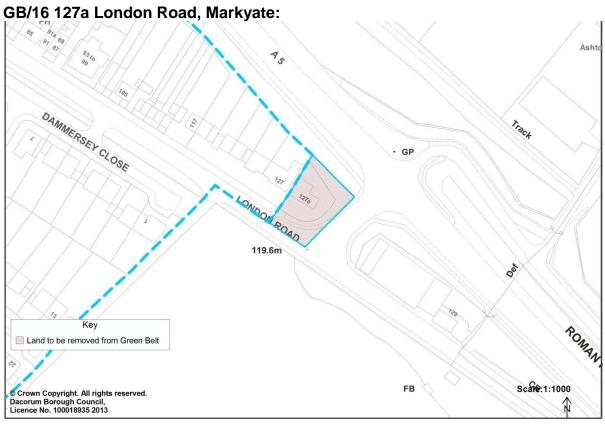


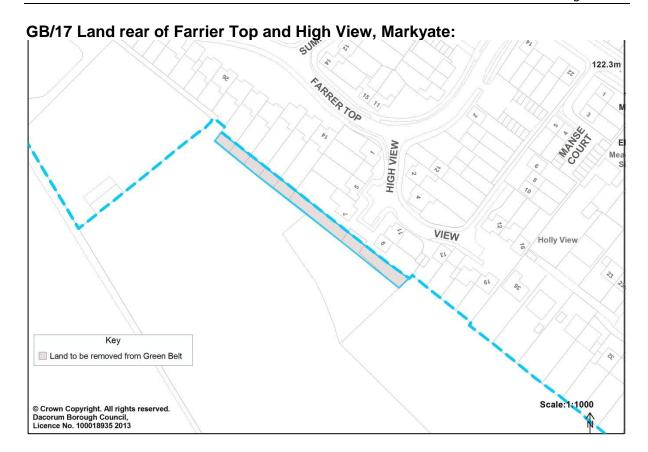




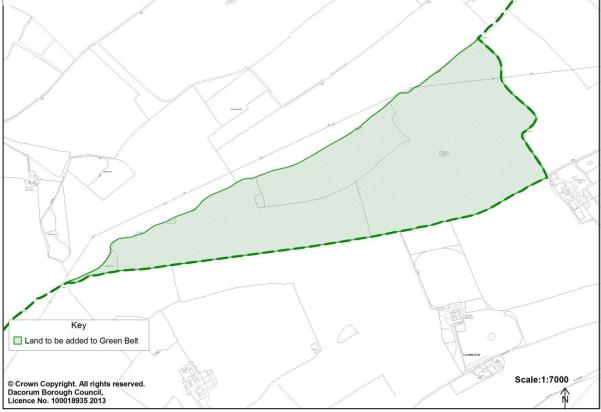




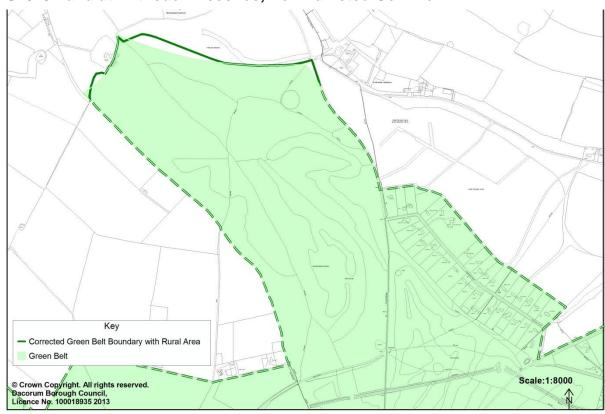








### **GB/19 Land at Frithsden Beeches, Berkhamsted Common:**



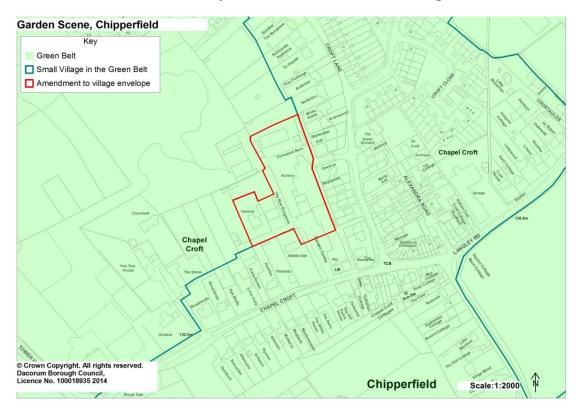


© Crown Copyright. All rights reserved. Dacorum Borough Council, Licence No. 100018935 2013

### **Small Villages in the Green Belt**

The amendments to the village boundaries below relate to additions to the following villages, where new sites are now to be included within the village envelope

### VB/1 Garden Scene Nursery, Hermes and The New Bungalow



#### VB/2 22 and 23 College Close



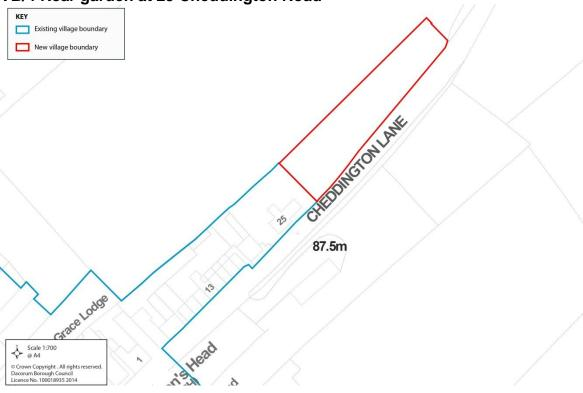
#### VB/3 Linnins Pond, Flamstead



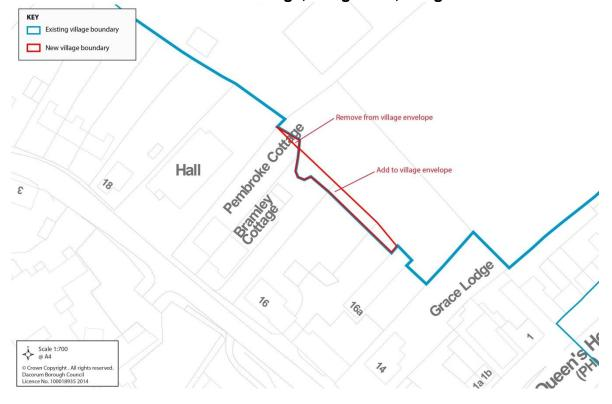
### **Small Villages in the Rural Area**

The amendments to the village boundaries below relate to an addition and a correction to Long Marston

VB/4 Rear garden at 25 Cheddington Road



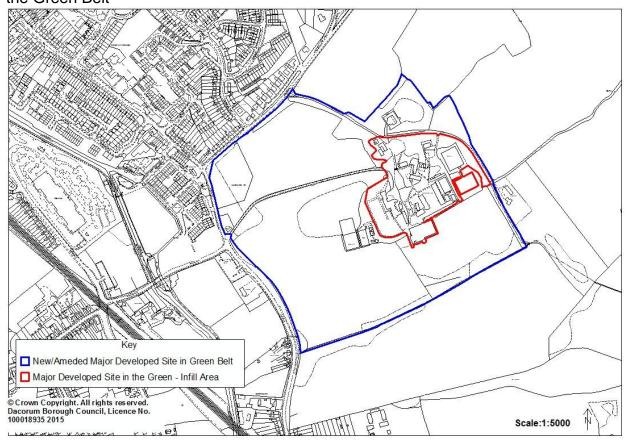
VB/5 Land r/o 16 to Pembroke Cottage, Tring Road, Long Marston



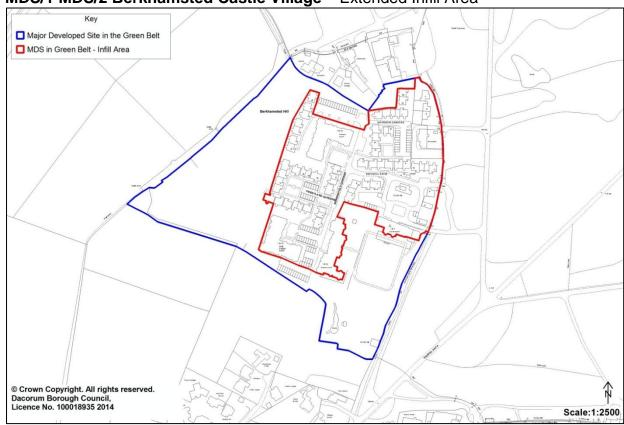
### Major Developed Sites in the Green Belt

### SC2 (below)

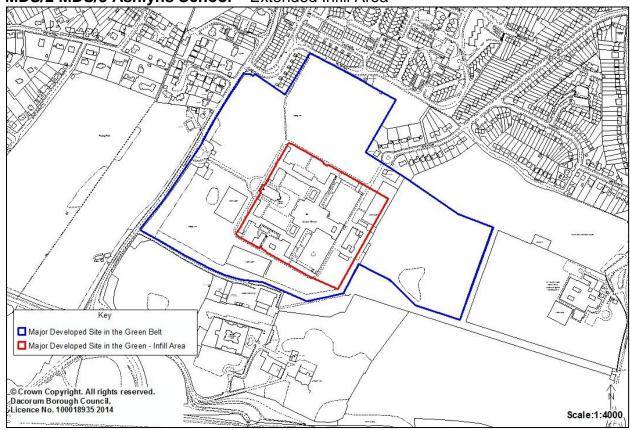
# MDS/1 Abbots Hill School - Defined boundaries for New Major Developed Site in the Green Belt



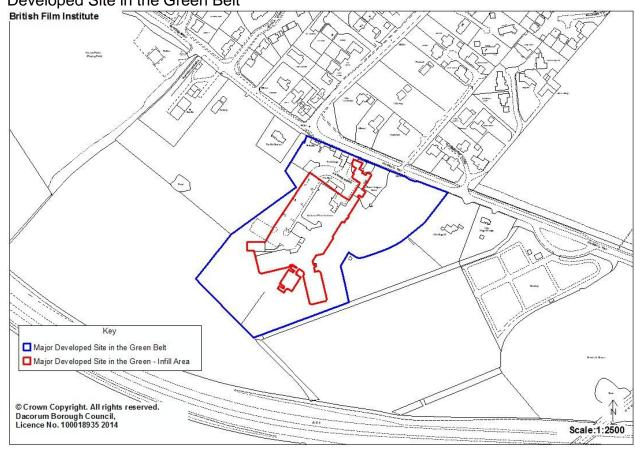


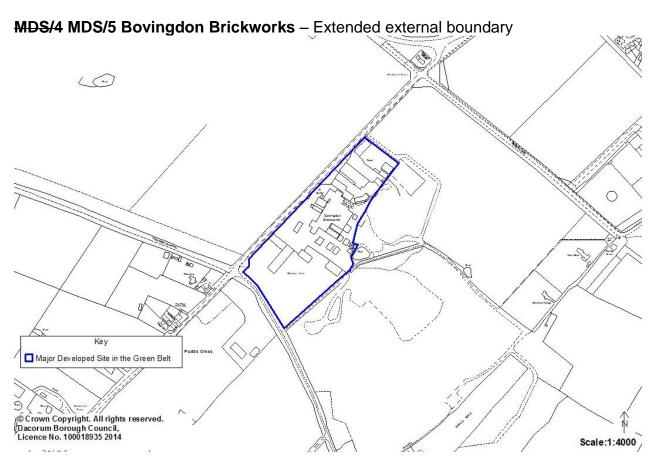


#### MDS/2 MDS/3 Ashlyns School - Extended Infill Area



# MDS/3 MDS/4 British Film Institute – Defined boundaries for New Major Developed Site in the Green Belt

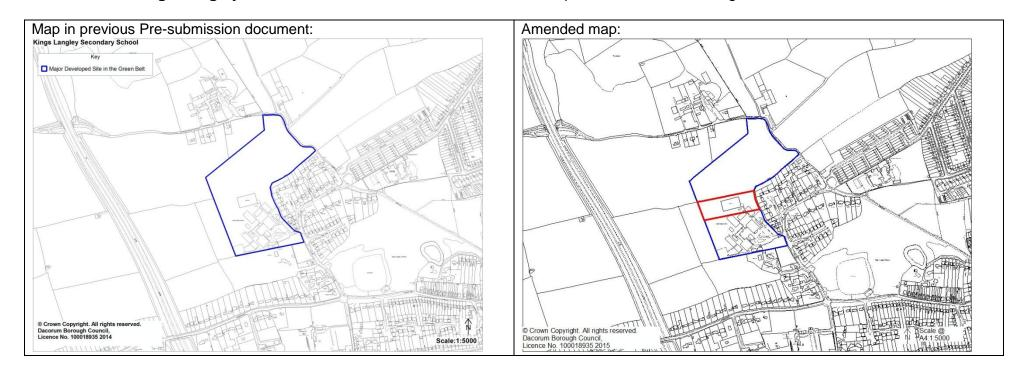






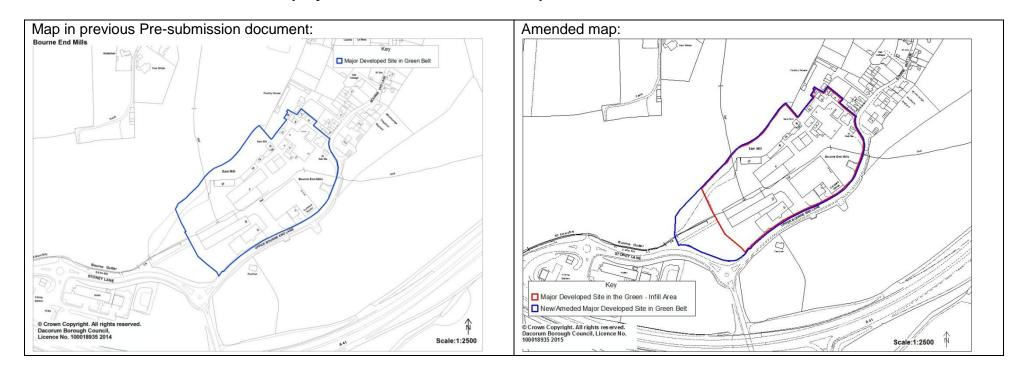
### SC3 (below) (also see MC70)

MDS/6 MDS/7 Kings Langley School - Infill Area removed due to redevelopment of school buildings. New infill area defined.



#### SC4 (below) (also see MC71)

#### MDS/7 MDS/8 Bourne End Mills Employment Area - External boundary amended



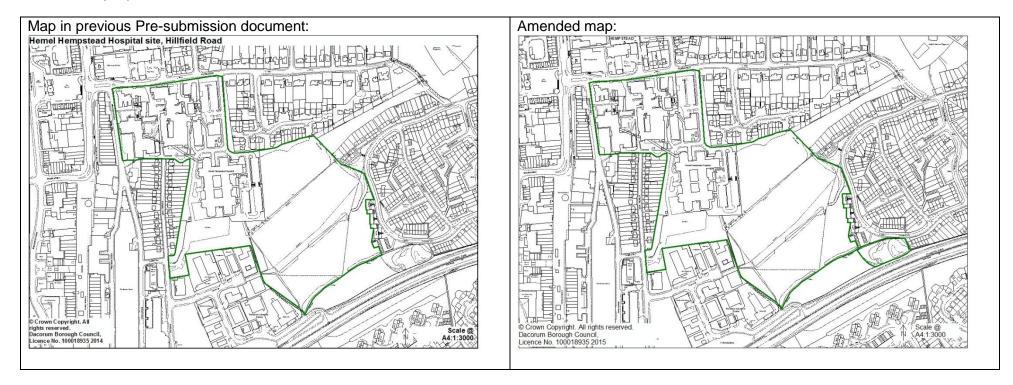
### **Mixed Use Proposals**

MU/1 West Herts College site and Civic Zone, c/o Queensway/Marlowes/Combe Street (north)/ Leighton Buzzard Road, Hemel Hempstead – new proposal



#### MC5 (below)

MU/2 Hemel Hempstead Hospital Site, Hillfield Road, Hemel Hempstead – new proposal and remove existing social and community and leisure proposals



# **MU/3 Paradise/Wood Lane, Hemel Hempstead** – new proposal and remove GEA designation



MU/4 Hemel Hempstead Station Gateway, London Road, Hemel Hempstead – new proposal



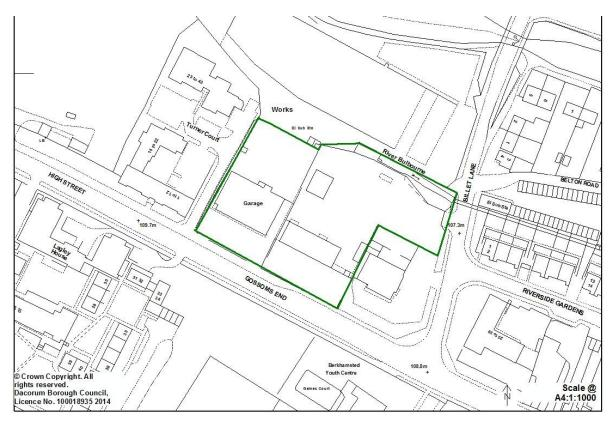
# **MU/5 Bunkers Park, Bedmond Road, Hemel Hempstead** – new proposal and remove existing leisure proposal



**MU/6 Land at Durrants Lane, Shootersway, Berkhamsted** – new proposal and remove existing housing, social and community and leisure proposals



**MU/7 Gossoms End/Billet Lane, Berkhamsted** – new proposal and remove existing GEA designation



#### MC10 (below)

# MU/8 Former Police Station, c/o High Street/Kings Road, Berkhamsted – new proposal



### MC11 (below)

# MU/9 Berkhamsted Civic Centre and land to r/o High Street, Berkhamsted – new proposal

